1959-1963 DANDENONG RD, CLAYTON LANDSCAPE WORKS

FEB 2025

DRAWING REGISTER

DRAWING NAME	SHEETS	REV
LCD 001 COVER SHEET AND LOCATION PLAN	SHEET 1 OF 4	P3
LCD 002 LANDSCAPE PLAN - GROUND FLOOR	SHEET 2 OF 4	P3
LCD 003 LANDSCAPE PLAN - LEVEL 3	SHEET 3 OF 5	P3
LCD 004 LANDSCAPE PLAN - LEVEL 4	SHEET 4 OF 5	P3

ADVERTISED COPY - CITY OF MONASH This copied document is made available for the sole purpose of enabling its consideration and review as part of a planning process under the Planning and Environment Act. The document must not be used for any purpose which may breach copyright.





/ NOT TO SCALE

MAY NOT BE REPRODUCED OR DISTRIBUTED WITHOUT PRIOR PERMISSION FROM THE LANDSCAPE ARCHITECT. STATUS

COMMENCING WORK. REPORT ALL DISCREPANCIES TO SUPERINTENDENT PRIOR TO CONSTRUCTION. FIGURED DIMENSIONS TO BE TAKEN INPREFERENCE TO SCALED DRAWINGS. ALL DRAWINGS

WARNING

BEWARE OF UNDERGROUND SERVICES. THE LOCATIONS OF UNDERGROUND SERVICES ARE INDICATIVE ONLY. THEIR EXACT POSITION SHOULD BE PROVEN ON SITE. DIAL B4 U DIG PH: 1100

CONTRACTOR TO VERIFY ALL DIMENSIONS ON SITE BEFORE

FOR PERMIT APPLICATION NOT FOR CONSTRUCTION

	REVISION	DATE
-	FOR PERMIT APPLICATION	20/11/20
Ρ	FOR PERMIT APPLICATION	02/03/21
P1	FOR PERMIT APPLICATION	17/05/21
P2	FOR PERMIT APPLICATION	22/08/23
P3	FOR PERMIT APPLICATION	19/02/2025
-		





CLIENT

PROJECT

DRAWN

BY/SV

CLAYTON

DRAWING TITLE

DRAWING NUMBER

LCD-001

1

PLOT DATE

19/02/2025

METAXAS

METAXAS ARCHITECTS PTY LTD U25/22-24 Bosisto St, Richmond VIC 3121

1959-63 DANDENONG ROAD,

COVER PAGE AND LOCATION PLAN

SCALE

-

A1 A3

CLIENT REF

-

15m

REV

P3

CHECKED

8

JOB NUMBER

20.546

SS

Level 4, 136 Exhibition Street Melbourne VIC 3000 Tel. +61 3 9654 8844 Fax. +61 3 9654 8088 Email info@hansenpartnership.com.au Web www.hansenpartnership.com.au



WARNING

BEWARE OF UNDERGROUND SERVICES. THE LOCATIONS OF UNDERGROUND SERVICES ARE INDICATIVE ONLY. THEIR EXACT POSITION SHOULD BE PROVEN ON SITE. DIAL B4 U DIG PH: 1100

CONTRACTOR TO VERIFY ALL DIMENSIONS ON SITE BEFORE COMMENCING WORK. REPORT ALL DISCREPANCIES TO SUPERINTENDENT PRIOR TO CONSTRUCTION. FIGURED DIMENSIONS TO BE TAKEN INPREFERENCE TO SCALED DRAWINGS. ALL DRAWINGS MAY NOT BE REPRODUCED OR DISTRIBUTED WITHOUT PRIOR PERMISSION FROM THE LANDSCAPE ARCHITECT.

STATUS

FOR PERMIT APPLICATION NOT FOR CONSTRUCTION

	REVISION	DATE
-	FOR PERMIT APPLICATION	20/11/20
P	FOR PERMIT APPLICATION	02/03/21
P1	FOR PERMIT APPLICATION	17/05/21
P2	FOR PERMIT APPLICATION	22/08/23
P3	FOR PERMIT APPLICATION	24/02/2025

LEGEND GROUND FLOOR

EXTENT OF WORKS E.O.W (\cdot)

PROPOSED EVERGREEN TREES

PROPOSED DECIDUOUS TREES

EXISTING TREE

PROPOSED SHRUBS

PROPOSED GARDEN BED PLANTING

TURF

 $\left(\right)$

PAVERS TO APARTMENT TERRACES FEATURE CONCRETE PAVERS TO COMMUNAL AREAS (ALL AREAS)



Level 4, 136 Exhibition Street Melbourne VIC 3000 Tel. +61 3 9654 8844 Fax. +61 3 9654 8088 Email info@hansenpartnership.com.au Web www.hansenpartnership.com.au

hansen

CLIENT METAXAS METAXAS ARCHITECTS PTY LTD U25/22-24 Bosisto St, Richmond VIC 3121

PROJECT 1959-63 DANDENONG ROAD, CLAYTON

DRAWING TITLE

Landscape Plan - Ground Floor

SCALE A1 DRAWN CHECKED A3 BY/SV 1:150 1:300 PLOT DATE JOB NUMBER CLIENT REF 24/02/2025 20.546 REV DRAWING NUMBER

Typical H x W (m) Spacing Installed Size Quantity 10 x 5 As shown 150L pot 5 x 4 As shown 150L pot 7 x 3 As shown 150L pot 12 x 5 As shown 150L pot 10 x 8 As shown 150L pot 8 x 5 As shown 150L pot 3.5 x 1.5 As shown 150mm pot 1.5 x 1 As shown 150mm pot 0.5 x 0.5 2 per m2 150mm pot 1 x 1 1 per m2 150mm pot 1 x 1m As shown 150mm pot 5 x 3 As shown 150L pot 1.5 x 1.5 1 per m2 150mm pot 0.2 x 0.4 6 per m2 150mm pot 0.15 x 1 4 per m2 150mm pot 0.6 x 0.45 4 per m2 75mm pot 0.2 x 0.5 2 per m2 150mm pot 0.2 x 2 2 per m2 150mm pot

LCD-002

P3



01 Landscape Plan SCALE 1:150@A1 1:300@A3

PROPOSED PLANTING SCHEDULE

J.	Code	Botanical Name	Common Name	×	
		Grasses and Groundcover			
	LIR mus	Liriope muscari 'Monroe White'	White Lily Turf		
	LIR sil	Liriope muscari 'Silverlawn'	Silverlawn Lily Turf	0	

WARNING BEWARE OF UNDERGROUND SERVICES. THE LOCATIONS OF UNDERGROUND SERVICES ARE INDICATIVE ONLY. THEIR EXACT POSITION SHOULD BE PROVEN ON SITE. DIAL B4 U DIG PH: 1100

CONTRACTOR TO VERIFY ALL DIMENSIONS ON SITE BEFORE COMMENCING WORK. REPORT ALL DISCREPANCIES TO SUPERINTENDENT PRIOR TO CONSTRUCTION. FIGURED DIMENSIONS TO BE TAKEN INPREFERENCE TO SCALED DRAWINGS. ALL DRAWINGS MAY NOT BE REPRODUCED OR DISTRIBUTED WITHOUT PRIOR PERMISSION FROM THE LANDSCAPE ARCHITECT.

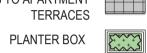
STATUS

FOR PERMIT APPLICATION NOT FOR CONSTRUCTION

	REVISION	DATE
-	FOR PERMIT APPLICATION	20/11/20
Ρ	FOR PERMIT APPLICATION	02/03/21
P1	FOR PERMIT APPLICATION	17/05/21
P2	FOR PERMIT APPLICATION	22/08/23
P3	FOR PERMIT APPLICATION	18/02/2025

LEGEND LEVEL 3

CONCRETE TILES TO APARTMENT TERRACES





Level 4, 136 Exhibition Street Melbourne VIC 3000 Tel. +61 3 9654 8844 Fax. +61 3 9654 8088 Email info@hansenpartnership.com.au Web www.hansenpartnership.com.au

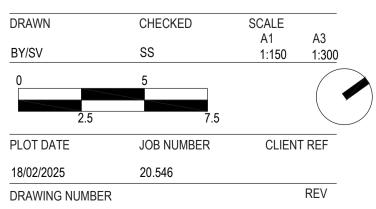
hansen CLIENT

METAXAS METAXAS ARCHITECTS PTY LTD U25/22-24 Bosisto St, Richmond VIC 3121

PROJECT

1959-63 DANDENONG ROAD, CLAYTON

DRAWING TITLE Landscape Plan - Level 3





LCD-003

P3



DENONG ROAD DAN



Landscape Plan SCALE 1:150@A1 1:300@A3

	PLANTING SCHEDULE					
Code	Botanical Name	Common Name	Typical H x W (m)	Spacing	Installed Size	Quanti
	Trees					
CIT lim	Citrus limon Meyer Lemon'	Meyer Lemon	3 x 2	As shown	150L pot	
	Shrub					
WES fru	Westringia fruticosa Low Horizon'	Westringia 'Low Horizon'	0.3 x 0.7	As shown	150L pot	
	Grasses and Groundcover					
DIC cri	Dichelachne crinita	Longhair plume grass	0.6 x 0.3	4 per m 2	100mm pot	
DIC rep	Dichondra repens	Kidney Weed	0.1 x 1.5	3 per m 2	100mm pot	
LIR mua	Liriope muscari 'Monroe White'	White Lily Turf	0.4 x 0.4	6 per m 2	150mm pot	
LIR ail	Liriope muscari "Silvertawn"	Silverbwin Lily Turf	0.35 x 0.4	6 per m 2	150mm pot	

WARNING

BEWARE OF UNDERGROUND SERVICES. THE LOCATIONS OF UNDERGROUND SERVICES ARE INDICATIVE ONLY. THEIR EXACT POSITION SHOULD BE PROVEN ON SITE. DIAL B4 U DIG PH: 1100

CONTRACTOR TO VERIFY ALL DIMENSIONS ON SITE BEFORE COMMENCING WORK. REPORT ALL DISCREPANCIES TO SUPERINTENDENT PRIOR TO CONSTRUCTION. FIGURED DIMENSIONS TO BE TAKEN INPREFERENCE TO SCALED DRAWINGS. ALL DRAWINGS

MAY NOT BE REPRODUCED OR DISTRIBUTED WITHOUT PRIOR PERMISSION FROM THE LANDSCAPE ARCHITECT.

STATUS

FOR PERMIT APPLICATION NOT FOR CONSTRUCTION


	REVISION	DATE
-	FOR PERMIT APPLICATION	20/11/20
Ρ	FOR PERMIT APPLICATION	25/02/21
P1	FOR PERMIT APPLICATION	14/05/21
P2	FOR PERMIT APPLICATION	22/08/23
P3	FOR PERMIT APPLICATION	19/02/2025

LEGEND LEVEL 4

PROPOSED EVERGREEN TREE

PROPOSED SHRUBS

PROPOSED GARDEN BED PLANTING FEATURE CONCRETE PAVERS TO COMMUNAL AREAS (ALL AREAS) CONCRETE TILES TO APARTMENT TERRACES TIMBER SEAT



PLANTER BOX



Level 4, 136 Exhibition Street Melbourne VIC 3000 Tel. +61 3 9654 8844 Fax. +61 3 9654 8088 Email info@hansenpartnership.com.au Web www.hansenpartnership.com.au

hansen

CLIENT METAXAS METAXAS ARCHITECTS PTY LTD U25/22-24 Bosisto St, Richmond VIC 3121

PROJECT

1959-63 DANDENONG ROAD, CLAYTON

DRAWING TITLE

e Quantity

Landscape Plan - Level 4

LCD-	-004		P 3
DRAWING NUMBER	R		REV
19/02/2025	20.546		
PLOT DATE	JOB NUMBER	CLIEN	TREF
0 2.5	5		
BY/SV	SS	1:150	1:300
DRAWN	CHECKED	SCALE A1	A3